

## Site Location Map

Scale 1:2500

Site Area = 0.482 Acres (0.195 Hectares)

Site Outlined In Red

'X' on map indicates approximate locations of site notices



Description:

Digital Landscape Model (DLM)

Publisher / Source:

Ordnance Survey Ireland (OSi)

Data Source / Reference:

PRIME2

File Format:

Autodesk AutoCAD (DWG\_R2013)

v 50324905 1.dwg

Clip Extent / Area of Interest (AOI):

LLX,LLY= 472503.065,615304.7428 LRX,LRY= 473086.065,615304.7428 ULX,ULY= 472503.065,615734.7428 URX,URY= 473086.065,615734.7428

Projection / Spatial Reference:

Projection= IRENET95\_Irish\_Transverse\_Mercator

\_\_\_\_\_

Centre Point Coordinates:

X,Y= 472794.565,615519.7428

Reference Index:

Map Series | Map Sheets 1:2,500 | 5519-C

Data Extraction Date:

\_\_\_\_\_ Date= 23-Mar-2023

Source Data Release:

DCMLS Release V1.162.115

**Product Version:** 

Version= 1.4

License / Copyright:

Ordnance Survey Ireland 'Terms of Use' apply. Please visit 'www.osi.ie/about/terms-conditions'.

Ordnance Survey Ireland, 2023

Compiled and published by Ordnance Survey Ireland, Phoenix Park, Dublin 8, Ireland.

Unauthorised reproduction infringes Ordnance Survey Ireland and Government of Ireland copyright.

All rights reserved. No part of this publication may be copied, reproduced or transmitted in any form or by any means without the prior written permission of the copyright owners.

The representation on this map of a road, track or footpath is not evidence of the existence of a right of way.

- 1. THIS DRAWING IS FOR PLANNING PERMISSION PURPOSES ONLY.
- 2. NOT FOR CONSTRUCTION. FURTHER DRAWINGS, SPECIFICATIONS AND DOCUMENTATION REQUIRED TO ENSURE COMPLIANCE WITH ALL RELEVANT BUILDING STANDARDS
- 3. DO NOT SCALE USE FIGURED DIMENSIONS ONLY.

Ordnance Survey maps never show legal property boundaries, nor do they show ownership of physical

## © Suirbhéireacht Ordanáis Éireann, 2023

Arna thiomsú agus arna fhoilsiú ag Suirbhéireacht Ordanáis Éireann, Páirc an Fhionnuisce, Baile Átha Cliath 8, Éire.

Sáraíonn atáirgeadh neamhúdaraithe cóipcheart Shuirbhéireacht Ordanáis Éireann agus Rialtas na hÉireann.

Gach cead ar cosnamh. Ní ceadmhach aon chuid den fhoilseachán seo a chóipeáil, a atáirgeadh nó a tharchur in aon fhoirm ná ar aon bhealach gan cead i scríbhinn roimh ré ó úinéirí an chóipchirt.

Ní hionann bóthar, bealach nó cosán a bheith ar an léarscáil seo agus fianaise ar chead slí.

Ní thaispeánann léarscail de chuid Ordanáis Shuirbheireacht na hÉireann teorann phointí dleathúil de mhaoin riamh, ná úinéireacht de ghnéithe fhisiciúla.





Issued for Part 8

	DIZGIN		4
31.01.2024	OOF	TC	В
23.08.2023	OOF	TC	Α
12.07.2023	OOF	TC	

## TADHG CASEY

architects

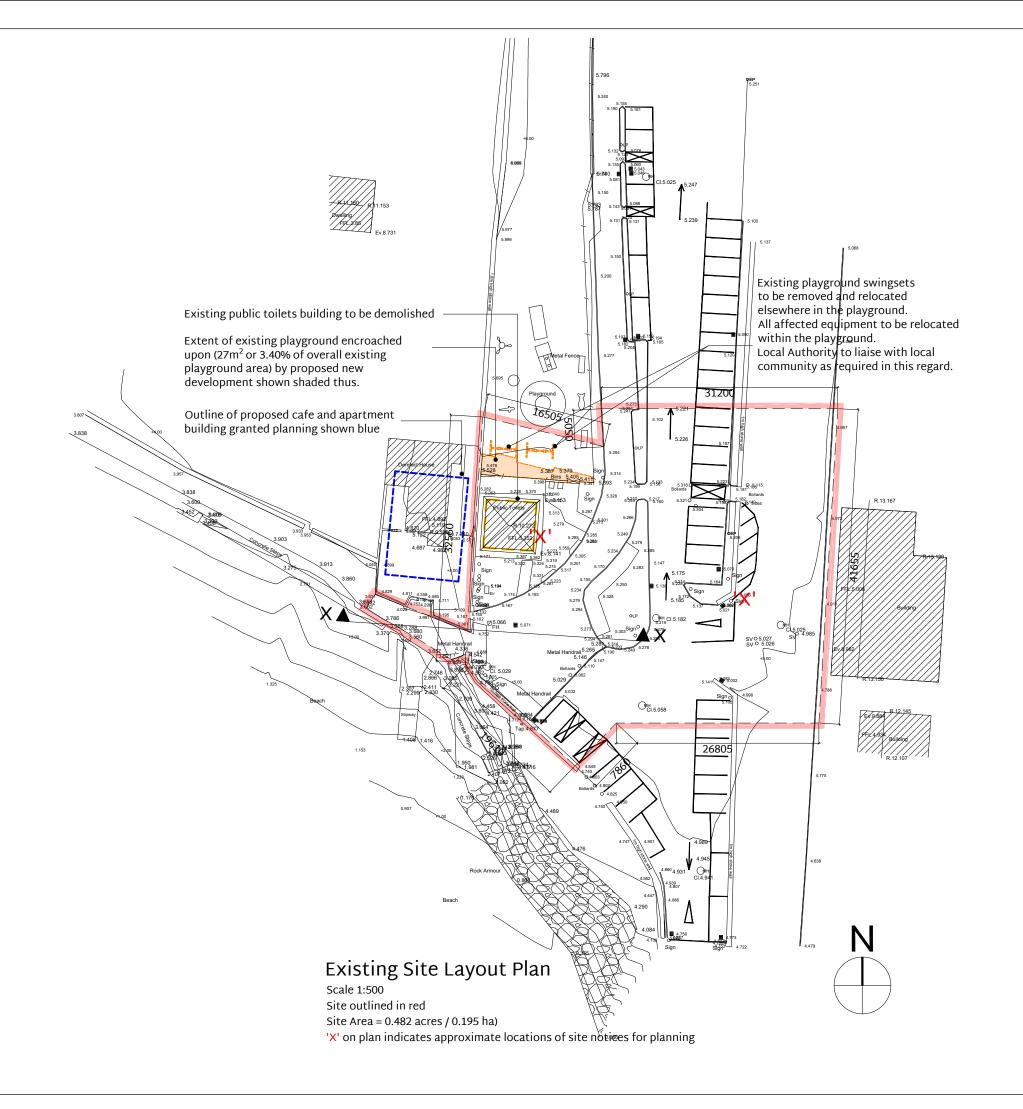
Water Sports Activities Centre - Fenit Kerry County Council & Fáilte Ireland

Site Location Map

1:2500 A3 Scale:

2220 Planning





- THIS DRAWING IS FOR PLANNING PERMISSION PURPOSES ONLY.
- NOT FOR CONSTRUCTION. FURTHER DRAWINGS, SPECIFICATIONS AND DOCUMENTATION REQUIRED TO ENSURE COMPLIANCE WITH ALL RELEVANT BUILDING STANDARDS.
- 3. DO NOT SCALE USE FIGURED DIMENSIONS ONLY.





II Claria	*Co	bhain,		
sued for Part 8	31.01.2024	OOF	TC	С
nor Revisions	11.12.2023	OOF	TC	В
nor Revisions	23.08.2023	OOF	TC	Α
sued	12.07.2023	OOF	TC	-

## TADHG CASEY

architects

Tralee Co. Kerry
Ireland V92 X6K5
www.tcarchitects.ie
info@tcarchitects.ie

Project: Water Sports Activities Centre - Fenit

Client: Kerry County Council & Fáilte Ireland

orawing: Existing Site Layout Plan

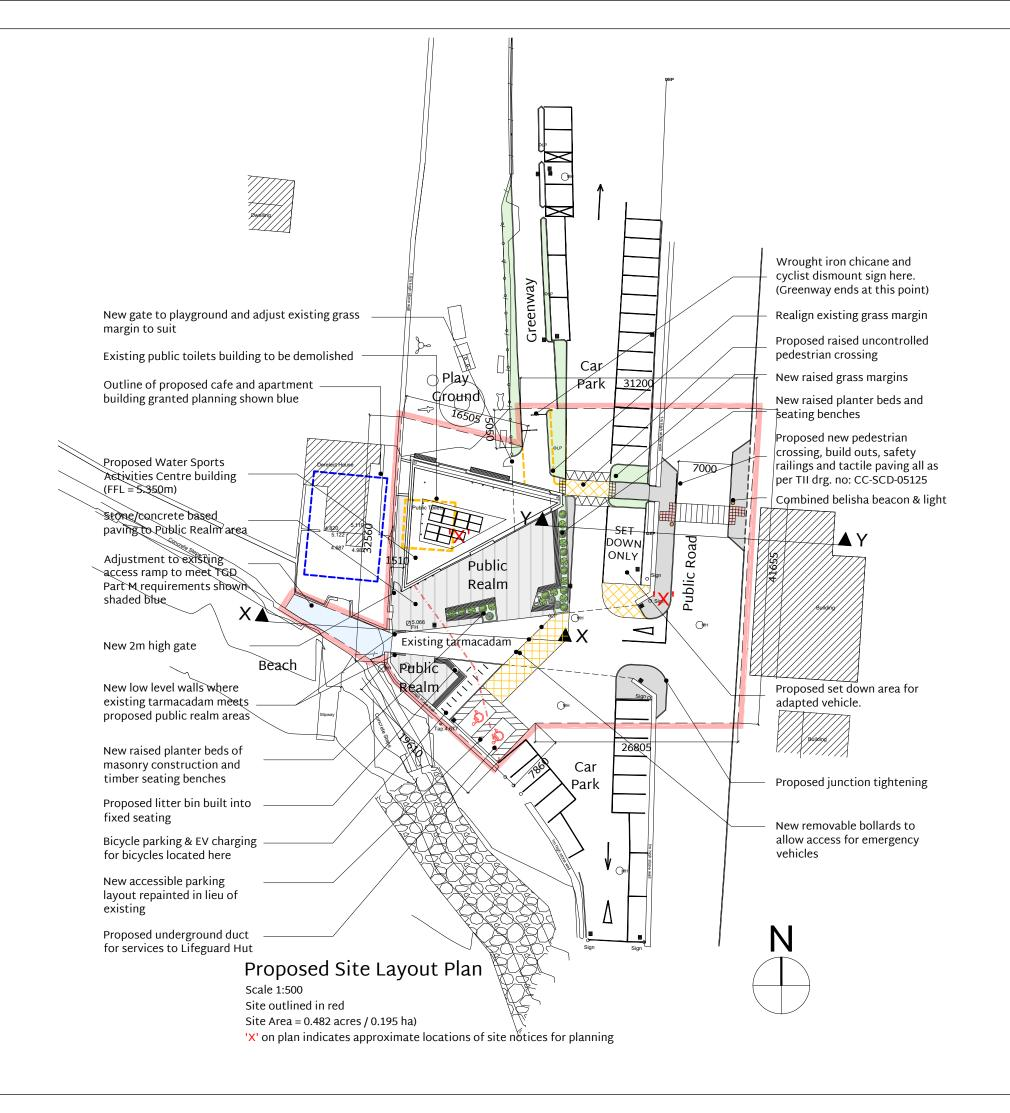
A3 Scale: 1:500

2220 Planning

Dwg. No: Rev: **101** C



s drawing is copyright Protected. No part of this document may be reproduced, distributed nitted, displayed, published or modified in any way without the prior permission of the copyright holde 2, Gesp Architects, except as agreed for use on a projects; in which the document was originally issued. A chitects NAS/Data(p) 68/2002/19220 Water Sports Activities at Fenit,04



- 1. THIS DRAWING IS FOR PLANNING PERMISSION PURPOSES ONLY.
- NOT FOR CONSTRUCTION. FURTHER DRAWINGS, SPECIFICATIONS AND
  DOCUMENTATION REQUIRED TO ENSURE COMPLIANCE WITH ALL
  RELEVANT BIJLI DING STANDARDS.
- 3. DO NOT SCALE USE FIGURED DIMENSIONS ONLY.







Issued for Part 8	31.01.2024	OOF	TC	С
Minor Revisions	11.12.2023	OOF	TC	В
Minor Revisions	23.08.2023	OOF	TC	Α
Issued	12.07.2023	OOF	TC	-
Revision Description:	Date:	Drn:	Ckd:	Rev:

## TADHG CASEY

architects

www.tcarchitects.ie info@tcarchitects.ie

Project: Water Sports Activities Centre - Fenit

Client: Kerry County Council & Fáilte Ireland

Drawing: Proposed Site Layout Plan

in a possed site Eary sur

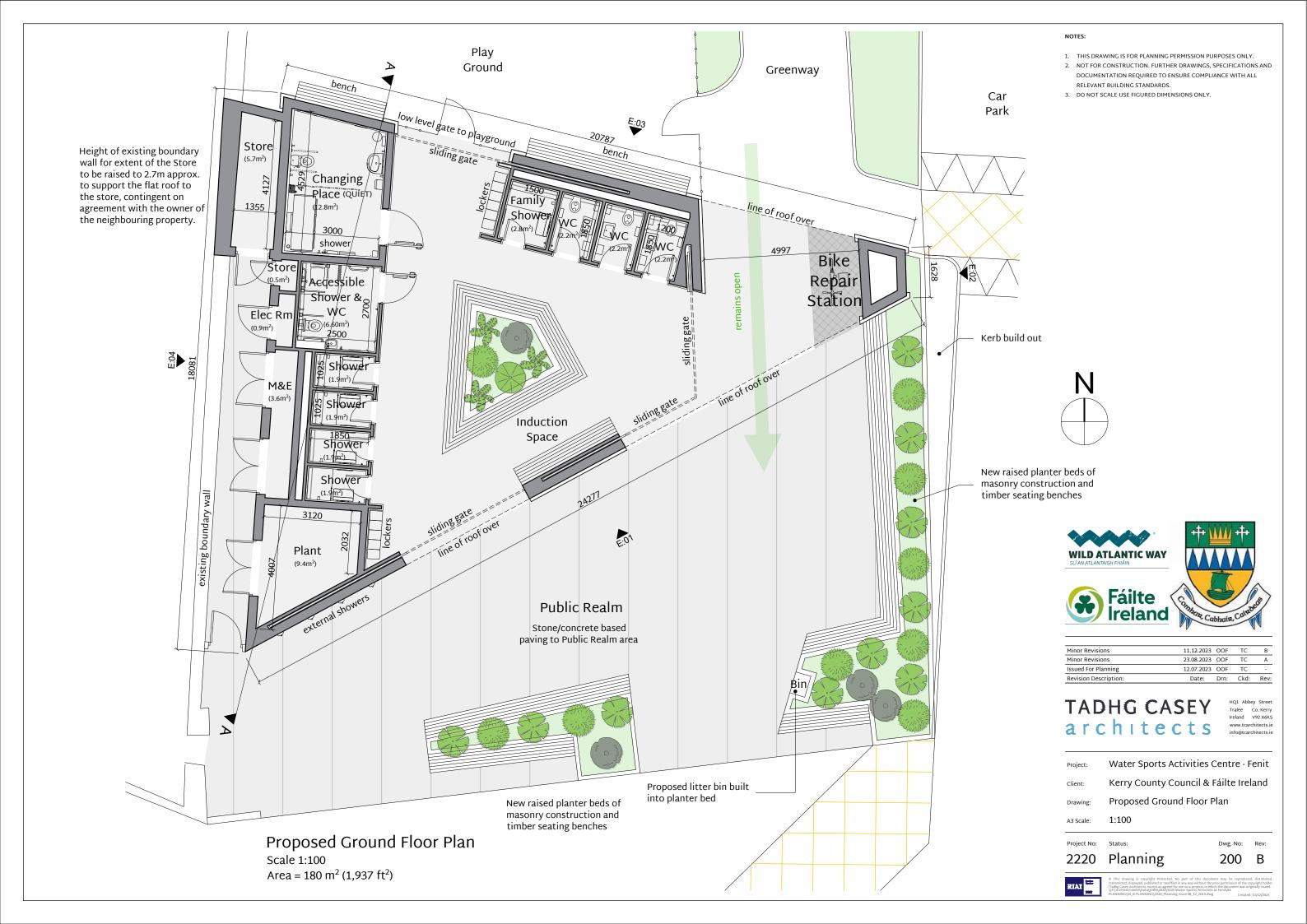
A3 Scale: 1:500

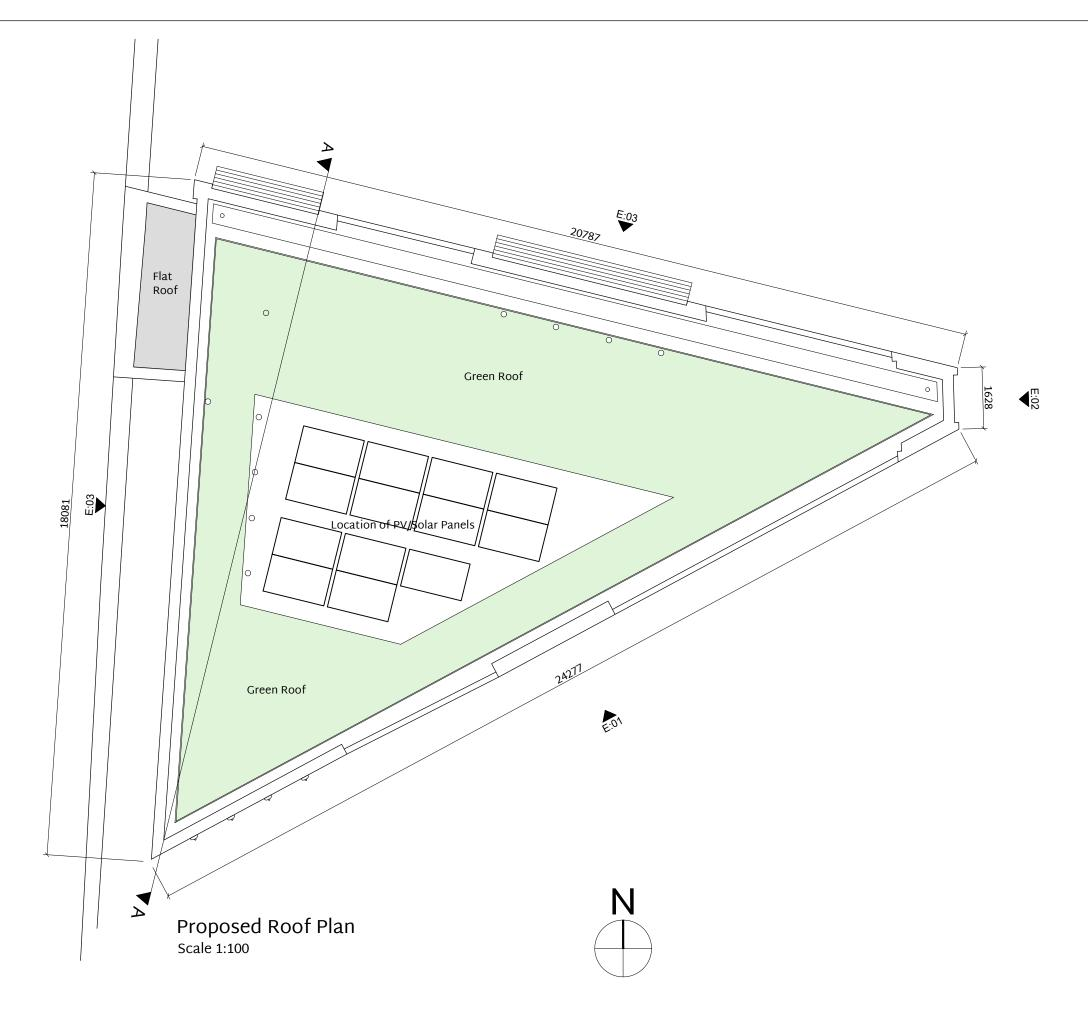
2220 Planning

Dwg. No: Rev: 102 C



rawing is copyright Protected. No part of this document may be reproduced, distributed, d, displayed, published or modified in any way without the prior permission of the copyright holder eye Architects, Secreta as age





- 1. THIS DRAWING IS FOR PLANNING PERMISSION PURPOSES ONLY.
- NOT FOR CONSTRUCTION. FURTHER DRAWINGS, SPECIFICATIONS AND DOCUMENTATION REQUIRED TO ENSURE COMPLIANCE WITH ALL RELEVANT BUILDING STANDARDS.
- 3. DO NOT SCALE USE FIGURED DIMENSIONS ONLY.







Minor Revisions	23.08.2023	OOF	TC	Α
Issued For Planning	12.07.2023	OOF	TC	-
Revision Description:	Date:	Drn:	Ckd:	Rev:

# TADHG CASEY

architects

www.tcarchitects.ie info@tcarchitects.ie

Project: Water Sports Activities Centre - Fenit

client: Kerry County Council & Fáilte Ireland

Drawing: Proposed Roof Plan

A3 Scale: 1:100

Chat No.

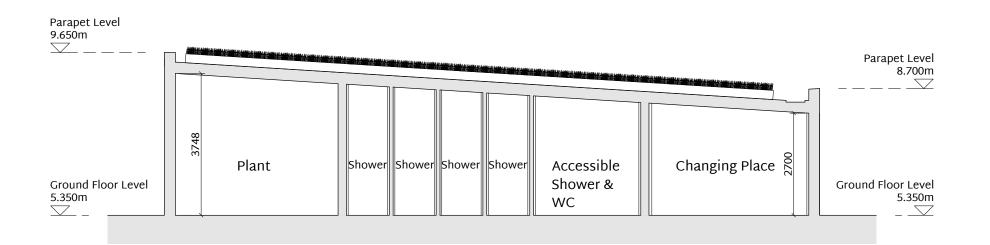
Dwg. I

2220 Planning

201 A



frawing is copyright Protected. No part of this document may be reproduced, distributed, ed, displayed, published or modified in any way without the prior permission of the copyright holder sey Architects, secpet as agreed for use on a projects in which the document was originally issued. ritectsNASQBAtQVGSQD27Q2DQ water Sports Activities at FenitQ4.



Proposed Section A-A Scale 1:100

## NOTES:

- 1. THIS DRAWING IS FOR PLANNING PERMISSION PURPOSES ONLY.
- 2. NOT FOR CONSTRUCTION. FURTHER DRAWINGS, SPECIFICATIONS AND DOCUMENTATION REQUIRED TO ENSURE COMPLIANCE WITH ALL RELEVANT BUILDING STANDARDS.
- 3. DO NOT SCALE USE FIGURED DIMENSIONS ONLY.





Minor Revisions	15.12.2023	OOF	TC	В
Minor Revisions	23.08.2023	OOF	TC	Α
Issued For Planning	12.07.2023	OOF	TC	-
Revision Description:	Date:	Drn:	Ckd:	Rev:

## TADHG CASEY

architects

Water Sports Activities Centre - Fenit

Kerry County Council & Fáilte Ireland

Proposed Section A-A

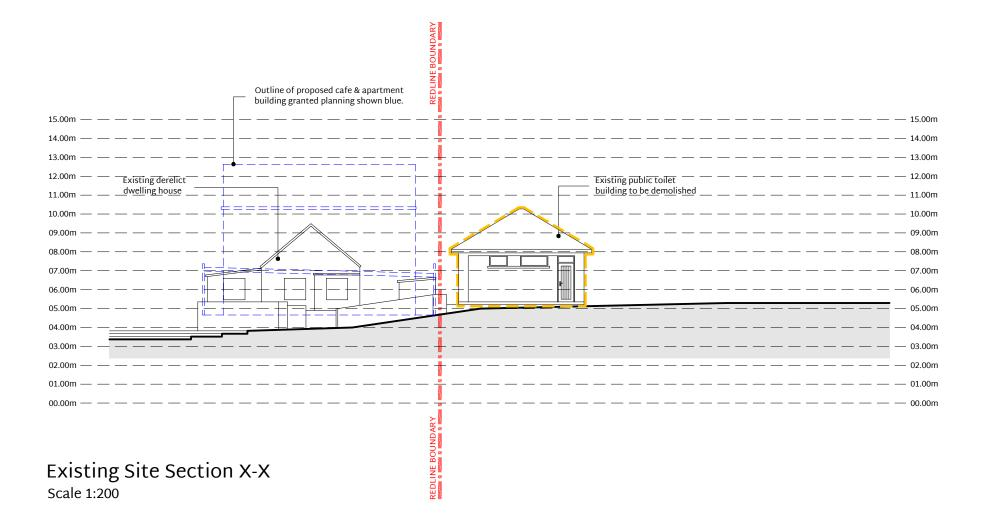
1:100 A3 Scale:

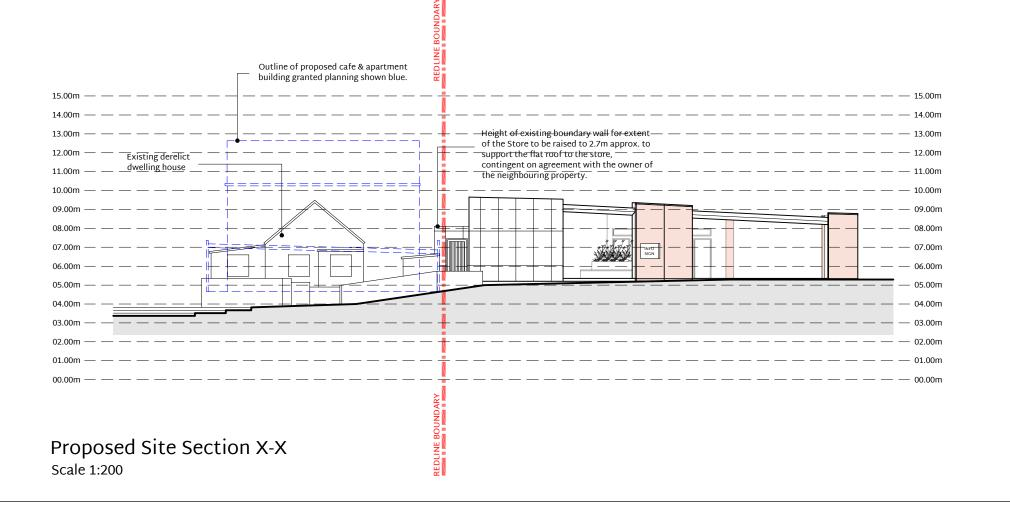
Dwg. No: 300

2220 Planning









- 1. THIS DRAWING IS FOR PLANNING PERMISSION PURPOSES ONLY.
- NOT FOR CONSTRUCTION. FURTHER DRAWINGS, SPECIFICATIONS AND DOCUMENTATION REQUIRED TO ENSURE COMPLIANCE WITH ALL RELEVANT BUILDING STANDARDS.
- 3. DO NOT SCALE USE FIGURED DIMENSIONS ONLY.







Minor Revisions	15.12.2023	OOF	TC	В
Minor Revisions	23.08.2023	OOF	TC	Α
Issued For Planning	12.07.2023	OOF	TC	-
Revision Description:	Date:	Drn:	Ckd:	Rev

# TADHG CASEY

architects

www.tcarchitects.ie info@tcarchitects.ie

F	Project:	Water Sports Activities Centre - Fenit

client: Kerry County Council & Fáilte Ireland

Existing & Proposed Site Section X-X

A3 Scale: 1:200

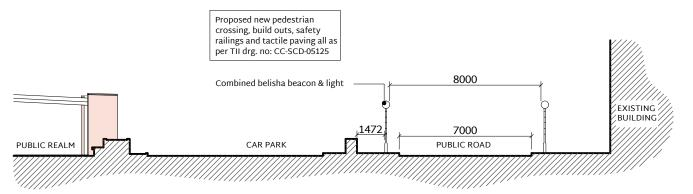
2220 Planning

Dwg. No: Rev

301 B



nis drawing is copyright Protected. No part of this document may be reproduced, distributed, mitted, displayed, published or modified in any way without the prior permission of the copyright holder or Casey Architects, except as a greed for use on a projects in which the document was originally issued. Architects/NAS/DARAJORS/DZCY/22O Water Sports Architects are ferritful MINIOLOG BE/LANING/DZCY/22D MINIOLOGY.



Proposed Site Section Y-Y Scale 1:200

- 1. THIS DRAWING IS FOR PLANNING PERMISSION PURPOSES ONLY.
- 2. NOT FOR CONSTRUCTION. FURTHER DRAWINGS, SPECIFICATIONS AND DOCUMENTATION REQUIRED TO ENSURE COMPLIANCE WITH ALL RELEVANT BUILDING STANDARDS.
- 3. DO NOT SCALE USE FIGURED DIMENSIONS ONLY.





(	Compar, Co	bhain	Caixo	00
	11.12.2023	OOF	TC	A

Minor Revisions	11.12.2023	OOF	TC	Α
Issued For Planning	23.08.2023	OOF	TC	-
Revision Description:	Date:	Drn:	Ckd:	Rev:

# TADHG CASEY

architects

Water Sports Activities Centre - Fenit

Kerry County Council & Fáilte Ireland

Proposed Site Section Y-Y

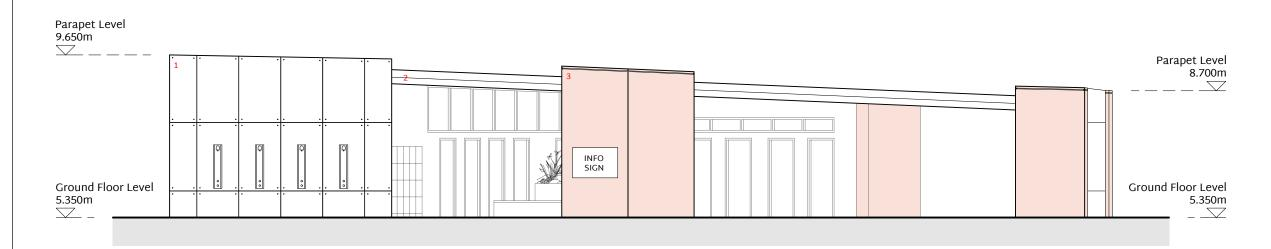
1:200 A3 Scale:

302 A

2220 Planning

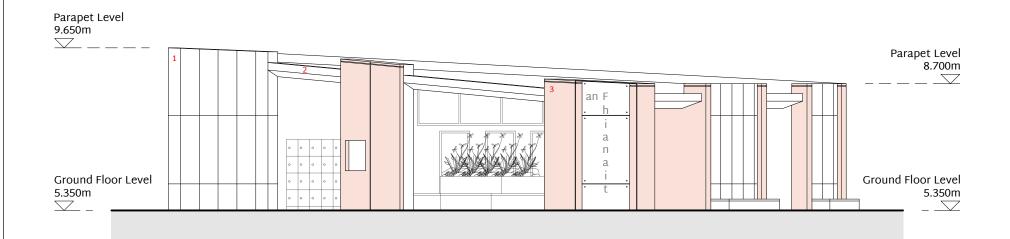






E:01 - Proposed South East Elevation

Scale 1:100



## E:02 - Proposed East Elevation

Scale 1:100

### NOTES:

- 1. THIS DRAWING IS FOR PLANNING PERMISSION PURPOSES ONLY.
- 2. NOT FOR CONSTRUCTION. FURTHER DRAWINGS, SPECIFICATIONS AND DOCUMENTATION REQUIRED TO ENSURE COMPLIANCE WITH ALL RELEVANT BUILDING STANDARDS.
- 3. DO NOT SCALE USE FIGURED DIMENSIONS ONLY.

## PROPOSED MATERIALS:

- PRECAST RC WALL PANELS, 'SPECIAL FINISH' REINFORCED CONCRETE ROOF SLAB SELECTED CORTEN CLADDING

- RENDERED FINISH, PAINTED HARDWOOD DOORS, PAINTED



15.12.2023	OOF	TC	В
23.08.2023	OOF	TC	Α
12.07.2023	OOF	TC	-
Date:	Drn:	Ckd:	Rev
	23.08.2023 12.07.2023	15.12.2023 OOF 23.08.2023 OOF 12.07.2023 OOF Date: Drn:	23.08.2023 OOF TC 12.07.2023 OOF TC

## **TADHG CASEY**

architects

Water Sports Activities Centre - Fenit

Kerry County Council & Fáilte Ireland

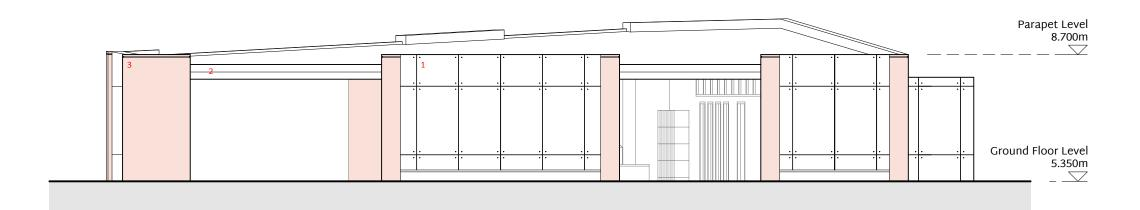
Proposed Elevations (Sheet 1 of 2)

1:100 A3 Scale:

2220 Planning

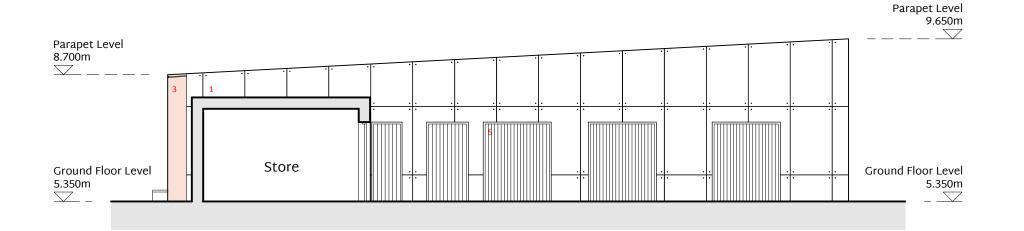






E:03 - Proposed North Elevation

Scale 1:100



E:04 - Proposed West Elevation

Scale 1:100

### NOTES:

- 1. THIS DRAWING IS FOR PLANNING PERMISSION PURPOSES ONLY.
- 2. NOT FOR CONSTRUCTION. FURTHER DRAWINGS, SPECIFICATIONS AND DOCUMENTATION REQUIRED TO ENSURE COMPLIANCE WITH ALL RELEVANT BUILDING STANDARDS.
- 3. DO NOT SCALE USE FIGURED DIMENSIONS ONLY.

## PROPOSED MATERIALS:

- PRECAST RC WALL PANELS, 'SPECIAL FINISH' REINFORCED CONCRETE ROOF SLAB SELECTED CORTEN CLADDING

- RENDERED FINISH, PAINTED HARDWOOD DOORS, PAINTED



Minor Revisions	15.12.2023	OOF	TC	В
Minor Revisions	23.08.2023	OOF	TC	Α
Issued For Planning	12.07.2023	OOF	TC	-
Revision Description:	Date:	Drn:	Ckd:	Rev:

## TADHG CASEY

architects

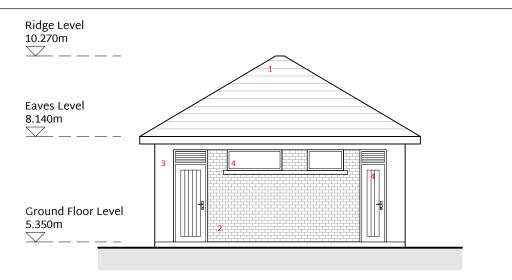
Water Sports Activities Centre - Fenit

Kerry County Council & Fáilte Ireland

Proposed Elevations (Sheet 2 of 2)

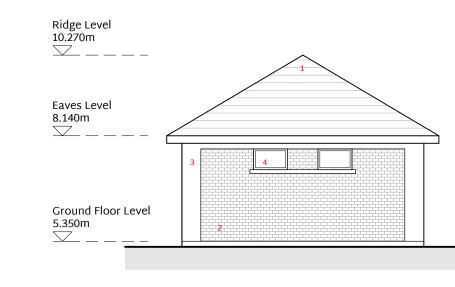
1:100 A3 Scale:





# Ridge Level 10.270m Eaves Level 8.140m **Ground Floor Level** 5.350m

## **Existing North Elevation Existing West Elevation** Scale 1:100 Scale 1:100

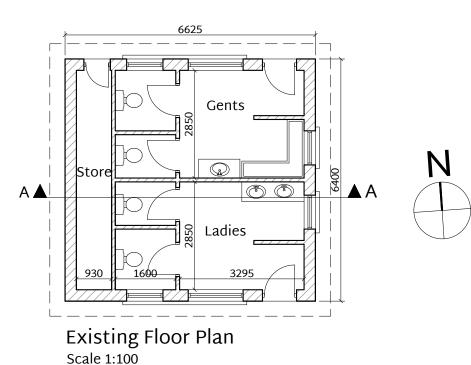


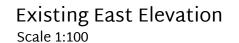
## **Existing South Elevation** Scale 1:100

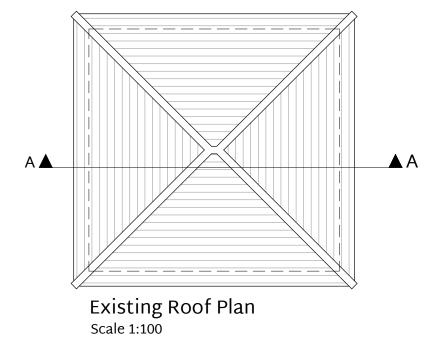
Ridge Level 10.270m

Eaves Level 8.140m

Ground Floor Level

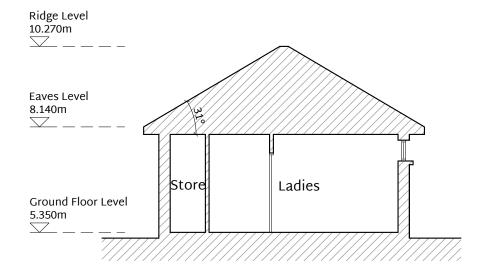






### NOTES:

- 1. THIS DRAWING IS FOR PLANNING PERMISSION PURPOSES ONLY.
- 2. NOT FOR CONSTRUCTION. FURTHER DRAWINGS, SPECIFICATIONS AND DOCUMENTATION REQUIRED TO ENSURE COMPLIANCE WITH ALL RELEVANT BUILDING STANDARDS.
- 3. DO NOT SCALE USE FIGURED DIMENSIONS ONLY.



**Existing Section A-A** Scale 1:100

## PROPOSED MATERIALS:

- SLATE ROOF FINISH STONE CLADDING
- RENDERED FINISH, PAINTED HARDWOOD WINDOWS & DOORS



Minor Revisions	23.08.2023	OOF	TC	Α
Issued For Planning	12.07.2023	OOF	TC	-
Revision Description:	Date:	Drn:	Ckd:	Rev:

## **TADHG CASEY**

architects

Water Sports Activities Centre - Fenit

Kerry County Council & Fáilte Ireland Existing Toilets (To Be Demolished)

1:100 A3 Scale:

2220 Planning





Existing Aerial View 1
Scale NTS

- 1. THIS DRAWING IS FOR PLANNING PERMISSION PURPOSES ONLY.
- 2. NOT FOR CONSTRUCTION. FURTHER DRAWINGS, SPECIFICATIONS AND DOCUMENTATION REQUIRED TO ENSURE COMPLIANCE WITH ALL RELEVANT BUILDING STANDARDS.
- 3. DO NOT SCALE USE FIGURED DIMENSIONS ONLY.



Minor Revisions	23.08.2023	OOF	TC	Α
Issued For Planning	12.07.2023	OOF	TC	-
Revision Description:	Date:	Drn:	Ckd:	Rev:

# TADHG CASEY architects

Water Sports Activities Centre - Fenit

Kerry County Council & Fáilte Ireland

Existing Aerial View 1

A3 Scale:

2220 Planning





Proposed Aerial View 1
Scale NTS

- 1. THIS DRAWING IS FOR PLANNING PERMISSION PURPOSES ONLY.
- NOT FOR CONSTRUCTION. FURTHER DRAWINGS, SPECIFICATIONS AND DOCUMENTATION REQUIRED TO ENSURE COMPLIANCE WITH ALL RELEVANT BUILDING STANDARDS.
- 3. DO NOT SCALE USE FIGURED DIMENSIONS ONLY.



Minor Revisions	23.08.2023	OOF	TC	Α
Issued For Planning	12.07.2023	OOF	TC	-
Revision Description:	Date:	Drn:	Ckd:	Rev:

# TADHG CASEY architects

Ireland V92 X6K5
www.tcarchitects.ie
info@tcarchitects.ie

Project: Water Sports Activities Centre - Fenit

Client: Kerry County Council & Fáilte Ireland

Drawing: Proposed Aerial View 1

A3 Scale: N

oject No: Status:

Dwg.

851 A

2220 Planning





Existing Aerial View 2
Scale NTS

- 1. THIS DRAWING IS FOR PLANNING PERMISSION PURPOSES ONLY.
- 2. NOT FOR CONSTRUCTION. FURTHER DRAWINGS, SPECIFICATIONS AND DOCUMENTATION REQUIRED TO ENSURE COMPLIANCE WITH ALL RELEVANT BUILDING STANDARDS.
- 3. DO NOT SCALE USE FIGURED DIMENSIONS ONLY.



Minor Revisions	23.08.2023	OOF	TC	Α
Issued For Planning	12.07.2023	OOF	TC	-
Revision Description:	Date:	Drn:	Ckd:	Rev:

# TADHG CASEY architects

Water Sports Activities Centre - Fenit

Kerry County Council & Fáilte Ireland

Existing Aerial View 2

NTS A3 Scale:

2220 Planning







Proposed Aerial View 2
Scale NTS

- 1. THIS DRAWING IS FOR PLANNING PERMISSION PURPOSES ONLY.
- NOT FOR CONSTRUCTION. FURTHER DRAWINGS, SPECIFICATIONS AND DOCUMENTATION REQUIRED TO ENSURE COMPLIANCE WITH ALL RELEVANT BUILDING STANDARDS.
- 3. DO NOT SCALE USE FIGURED DIMENSIONS ONLY.



Minor Revisions	23.08.2023	OOF	TC	Α
Issued For Planning	12.07.2023	OOF	TC	-
Revision Description:	Date:	Drn:	Ckd:	Rev:

# TADHG CASEY architects

ects | Ireland | V92 X6 | www.tcarchitect | info@tcarchitect

Project: Water Sports Activities Centre - Fenit

client: Kerry County Council & Fáilte Ireland

Drawing: Proposed Aerial View 2

A3 Scale: NT

2220 Planning

853 A



drawing is copyright Protected. No part of this document may be reproduced, distributed, ted, displayed, published or modified in any way without the prior permission of the copyright holder aspey Architects, secrept as agreed for use on a projects in which the document was originally issued. intectsNASQBA1QD6SQB02Q220 Water Sports Activities at FenitQA WAGNOUS PLANNING CARD PART PRINTING TO PRIVATE OF THE PRIVATE ASSESSION OF THE PRIVATE



Existing Aerial View 3
Scale NTS

- 1. THIS DRAWING IS FOR PLANNING PERMISSION PURPOSES ONLY.
- 2. NOT FOR CONSTRUCTION. FURTHER DRAWINGS, SPECIFICATIONS AND DOCUMENTATION REQUIRED TO ENSURE COMPLIANCE WITH ALL RELEVANT BUILDING STANDARDS.
- 3. DO NOT SCALE USE FIGURED DIMENSIONS ONLY.





Minor Revisions	23.08.2023	OOF	TC	Α
Issued For Planning	12.07.2023	OOF	TC	-
Revision Description:	Date:	Drn:	Ckd:	Rev:

# TADHG CASEY architects


Water Sports Activities Centre - Fenit

Kerry County Council & Fáilte Ireland

Existing Aerial View 3

A3 Scale:







Proposed Aerial View 3
Scale NTS

- 1. THIS DRAWING IS FOR PLANNING PERMISSION PURPOSES ONLY.
- NOT FOR CONSTRUCTION. FURTHER DRAWINGS, SPECIFICATIONS AND DOCUMENTATION REQUIRED TO ENSURE COMPLIANCE WITH ALL RELEVANT BUILDING STANDARDS.
- 3. DO NOT SCALE USE FIGURED DIMENSIONS ONLY.





# TADHG CASEY

architects www.

Project: Water Sports Activities Centre - Fenit

client: Kerry County Council & Fáilte Ireland

Drawing: Proposed Aerial View 3

A3 Scale: NT

2220 Planning

855 A



his drawing is copyright Protected. No part of this document may be reproduced, distributed, mitted displayed, published or modified in any way without the prior permission of the copyright holder log Casey Architects, except as agreed for use on a projects in which the document was originally issued. ArchitectsMSSJ0240953002/1202 Water Sports Architects at Penitylovites at



Proposed Signage
Scale NTS

- 1. THIS DRAWING IS FOR PLANNING PERMISSION PURPOSES ONLY.
- NOT FOR CONSTRUCTION. FURTHER DRAWINGS, SPECIFICATIONS AND DOCUMENTATION REQUIRED TO ENSURE COMPLIANCE WITH ALL RELEVANT BUILDING STANDARDS.
- 3. DO NOT SCALE USE FIGURED DIMENSIONS ONLY.





Minor Revisions	23.08.2023	OOF	TC	Α
Issued For Planning	12.07.2023	OOF	TC	-
Revision Description:	Date:	Drn:	Ckd:	Rev

## TADHG CASEY

architects

Tralee Co. Kerry
Ireland V92 X6K5
www.tcarchitects.ie
info@tcarchitects.ie

Project: Water Sports Activities Centre - Fenit

client: Kerry County Council & Fáilte Ireland

Drawing: Proposed Signage

A3 Scale: NTS

2220 Planning

Dwg. No:

856 A

© This drawing is copyrig transmitted, displayed, publ

This drawing is copyright Protected. No part of this document may be reproduced, distributed, smitted, displayed, published or modified in any way without the prior permission of the copyright holder flip Casey Architects, except as apreed for use on a pointest in which the document was originally issued. CArchitectsNAS(Data()D63)0207(2220 Water Sports Activities at Fenit()40 MINISIONA PLANNING/2220 PLANNING/2220 TARGET Planning for previoed exeminal review.



Proposed Front Public Realm Scale NTS

- 1. THIS DRAWING IS FOR PLANNING PERMISSION PURPOSES ONLY.
- 2. NOT FOR CONSTRUCTION. FURTHER DRAWINGS, SPECIFICATIONS AND DOCUMENTATION REQUIRED TO ENSURE COMPLIANCE WITH ALL RELEVANT BUILDING STANDARDS.
- 3. DO NOT SCALE USE FIGURED DIMENSIONS ONLY.





Minor Revisions	23.08.2023	OOF	TC	Α
Issued For Planning	12.07.2023	OOF	TC	-
Revision Description:	Date:	Drn:	Ckd:	Rev:

# TADHG CASEY architects

Water Sports Activities Centre - Fenit

Kerry County Council & Fáilte Ireland

Proposed Front Public Realm

A3 Scale:

2220 Planning









Proposed Rear View Scale NTS

- 1. THIS DRAWING IS FOR PLANNING PERMISSION PURPOSES ONLY.
- 2. NOT FOR CONSTRUCTION. FURTHER DRAWINGS, SPECIFICATIONS AND DOCUMENTATION REQUIRED TO ENSURE COMPLIANCE WITH ALL RELEVANT BUILDING STANDARDS.
- 3. DO NOT SCALE USE FIGURED DIMENSIONS ONLY.





Mnor Revisions	23.08.2023	OOF	TC	Α
Issued For Planning	12.07.2023	OOF	TC	-
Revision Description:	Date:	Drn:	Ckd:	Rev:

# TADHG CASEY architects

Water Sports Activities Centre - Fenit

Kerry County Council & Fáilte Ireland

Proposed Rear View

NTS A3 Scale:

2220 Planning



