

## 1 Public Rights of Way

The Planning and Development Acts 2000-2020 (Section 10(2)(o)) states that 'the preservation of public rights of way which give access to seashore, mountain, lakeshore, riverbank or other place of natural beauty or recreational utility, which public rights of way shall be identified both by marking them on at least one of the maps forming part of the development plan and by indicating their location on a list appended to the development plan'.

Policies and Objectives relating to Rights of Way can be found in Section 14.8 of the Draft Kerry County Development Plan 2022-2028.

It is important to note that this is not an exhaustive list and that the omission of a Right of Way from this list shall not be taken as an indication that such a Right of Way is not a Public Right of Way.

It is proposed to add ROW 6b, ROW 8a and ROW 41 to the list of public rights of way that was included in the Kerry County Development Plan 2015-2021.

KCDP 2022-2028	Description
ROW 1	Access to the beach from the L6003 in the townland of Castlequarter, Beal, Ballybunion.
ROW 2	Access to the beach from the L1002 opposite Ozone Tce, Ballybunion.
ROW 3	Access to the beach from the L6038 in the townland of Knoppoge, The Casheen.
ROW 4a	From the L10472 in Ballinprior to the beach, over Akeragh Bridge.
ROW 4b	From the L10472 in Ballinprior to the beach, crossing a bridge over the Akeragh River and then near the river until reaching the beach.
ROW 4c	From the L10472 in Ballinprior past the farm buildings and then to the beach along the south side of the Akeragh River.
ROW 4d	From the end of the L10470 along the tracks to the beach (Ballinprior / Commons).
ROW 5a	Access to the beach from the L10476 and associated parking area, Banna Mountain.
ROW 5b	Road between the L6092 and L10476, Banna Mountain.
ROW 5c	Access to the beach carpark and grass carpark surrounding the Banna Sea Rescue building in the townland of Carrahane Lower.
ROW 5d	Access to the beach and associated carpark in the townland of Banna Mountain.
ROW 6a	Access to the beach and associated carpark in the townland of Carrahane Lower.
ROW 6b <sup>1</sup>	Access to the beach from the L10483 at Carrahane Lower.
ROW 7	From the end of the L6501 in Barrow to the beach (through the Golf Course).
ROW 8a <sup>1</sup>	From the L10572 in Fenit past the Coastguard Station to the old boat house/slip adjacent to the car park in Fenit.
ROW 8b	The path from the carpark before the bridge to the pier in Fenit westwards along the coast.
ROW 9	Path along the canal in Tralee from the urban boundary to the carpark located at the end of the L10584, approx. 550m.
ROW 10a	Access to the beach via a track from the Derrymore Beach carpark.
ROW 10b	Access to the beach via a track from the end of the L8010 in Derrymore West.
ROW 11a	Access to the beach in Ballinknockane, Camp from the end of the L12164.
ROW 11b	Access to the beach in Tonakilly, Camp from the end of the L12163.
ROW 11c	Access to the beach in Cappaclogh East, Camp from the end of the L12162.
ROW 11d	Access to the beach in Cappaclogh West, Camp from the end of the L12161.

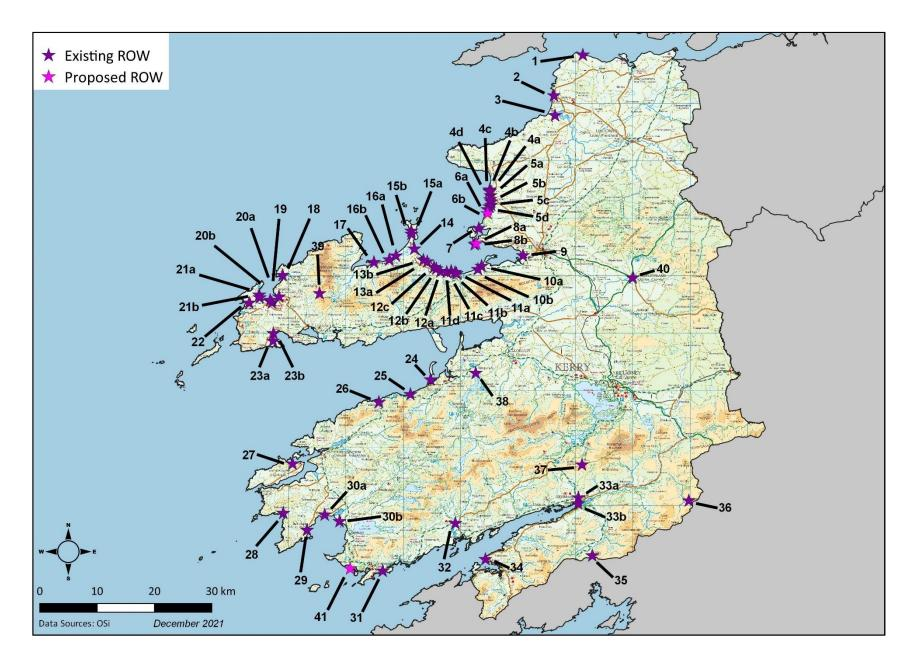
<sup>1</sup> Proposed Right of Way



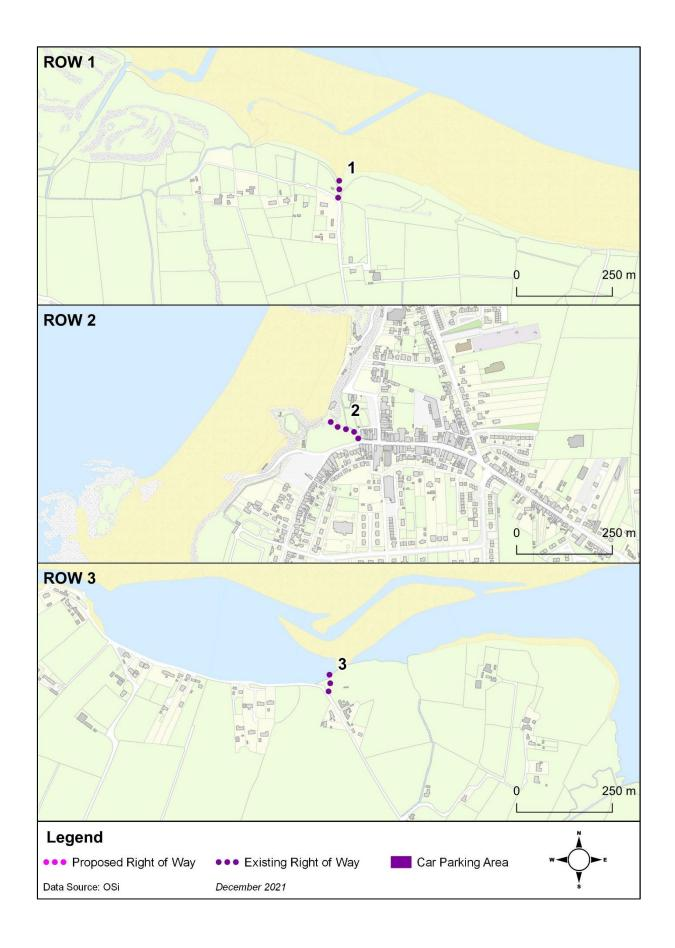
KCDP 2022-2028	Description
ROW 12a	Access to the beach via a track from the end of the L12160 in Meennascarty.
ROW 12b	Acccess to the beach from the end of the L12159 in Carrigaha ,Aughacasla South.
ROW 12c	Acccess to the beach from the end of the L12158 in Aughacasla South.
ROW 13a	Access to the beach via a track in Aughacasla North from the L12157.
ROW 13b	Access to the beach via a track from the L12263 in Tullaree, Aughacasla.
ROW 14	Access to the beach in Magherabeg by a track east from the L5014 south of Trench Bridge.
ROW 15a	Access to the beach in Magherabeg west from the L5014.
ROW 15b	Access to the beach in Kilshanning by the grotto from the L5014.
ROW 16a	Access to the beach in Barrack, Stradbally from the L5013.
ROW 16b	Access to the beach in Gowlane, Stradbally from the L8021.
ROW 17	Access to Fermoyle Beach from the L12110.
ROW 18	Access to Feohanagh Beach from the L12054.
ROW 19	Access from Muiríoch to the beach.
ROW 20a	Access to the beach from the L8033 Baile an Reannaigh.
ROW 20b	Access to the beach from the L8033 Wine Strand.
ROW 21a	Access to the beach from the end of the L8050 Gorta Dubh.
ROW 21b	Access to the beach from the end of the L8034 Gorta Dubh.
ROW 22	Access to the beach from the L8070 Ferriters Cove.
ROW 23a	Access to the beach from the L8074 Raheen.
ROW 23b	Access to the beach from the end of the L8042 Fionn Trá.
ROW 24	Access to the back beach in Rossbeigh from the end of the L11809, a distance of approx. 650m.
ROW 25	Access to the shore from the end of the L11645 in Coolnaharragill/Kilkeehagh.
ROW 26	Access to the beach in Kells from the L7519/L4016.
ROW 27	Access to the shore in Glanleam Knightstown from the end of the L11509.
ROW 28	Access to the beach from the L4003 in Rathkieran.
ROW 29	Path between public toilets and Ballinskelligs Beach Carpark.
ROW 30a	Access to the beach via a track from the end of the L7535 Reenroe.
ROW 30b	Access to the beach via a track from the junction of L4009 and L11582 Murreagh.
ROW 31	Access to the White Strand from the N70 at Carroll's Cove.
ROW 32	Access to the Sneem River adjacent to the bridge on the N70 in the centre of Sneem.
ROW 33a	Path between the N70 and the L7610 adjacent to the Kenmare Bay Hotel.
ROW 33b	From the end of the L7606 westwards for a distance of approx. 100m, The Pier, Kenmare.
ROW 34	Access to Kilmakillogue Viewing Point, including roadway, carpark and paths.
ROW 35	Track from the L11774 in Esk East to the County Bounds.
ROW 36	Track from the L11187 in Grousemount to the County Bounds.
ROW 37	The Old Kenmare Road from the L4052 to the Killarney National Park Boundary in Incheens.
ROW 38	Access to Caragh Lake via a track from the L4020 in Tooreennasliggaun.
ROW 39	Path/Track between the L12063 and L12037.
ROW 40	Paths along the River Maine in Castleisland.
ROW 41 <sup>2</sup>	From the end of the L11597 to the beach at Coomatloukane.

<sup>&</sup>lt;sup>2</sup> Proposed Right of Way

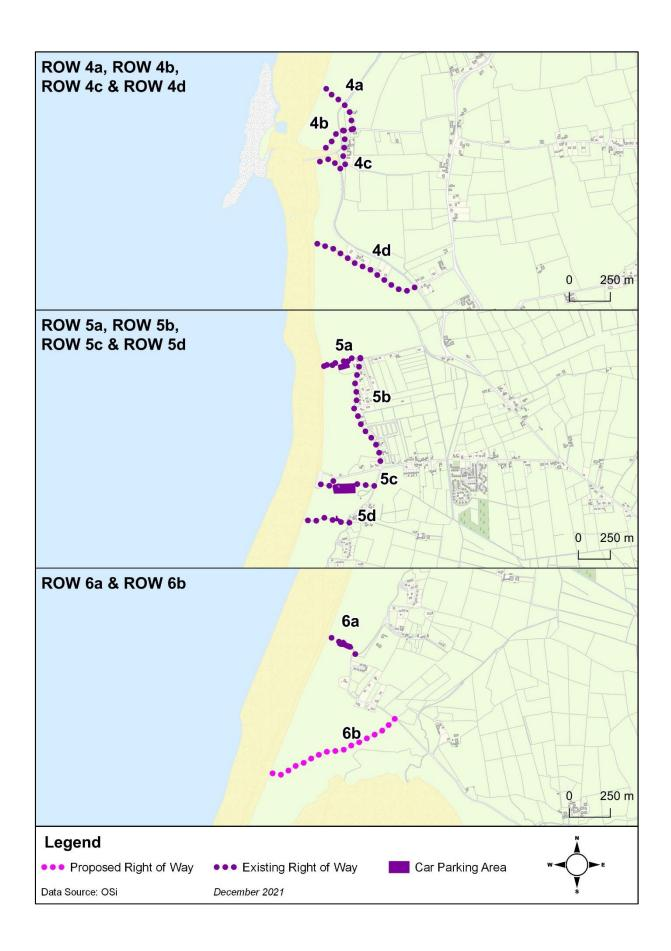




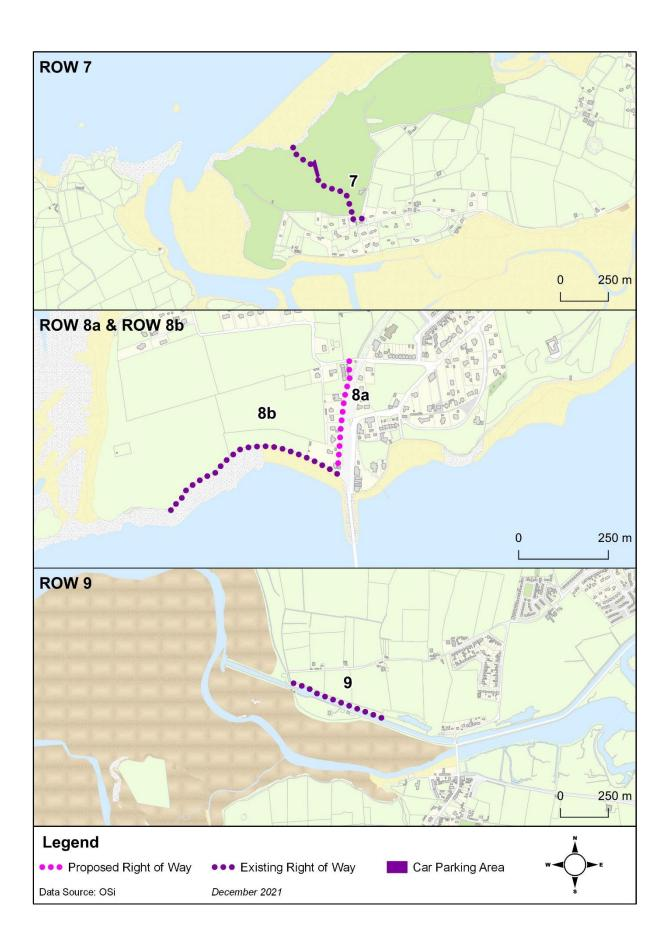








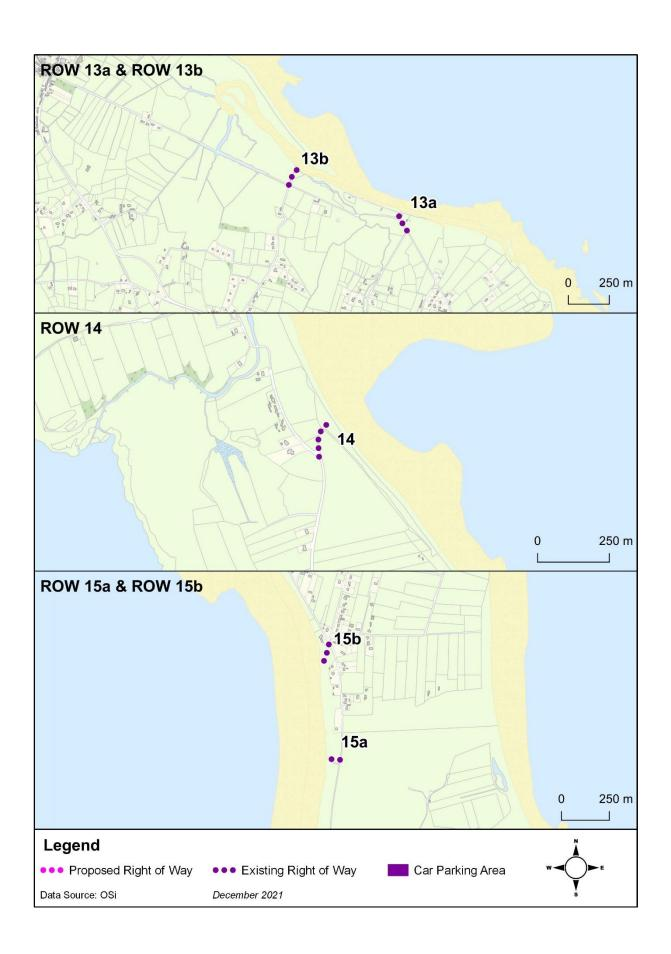




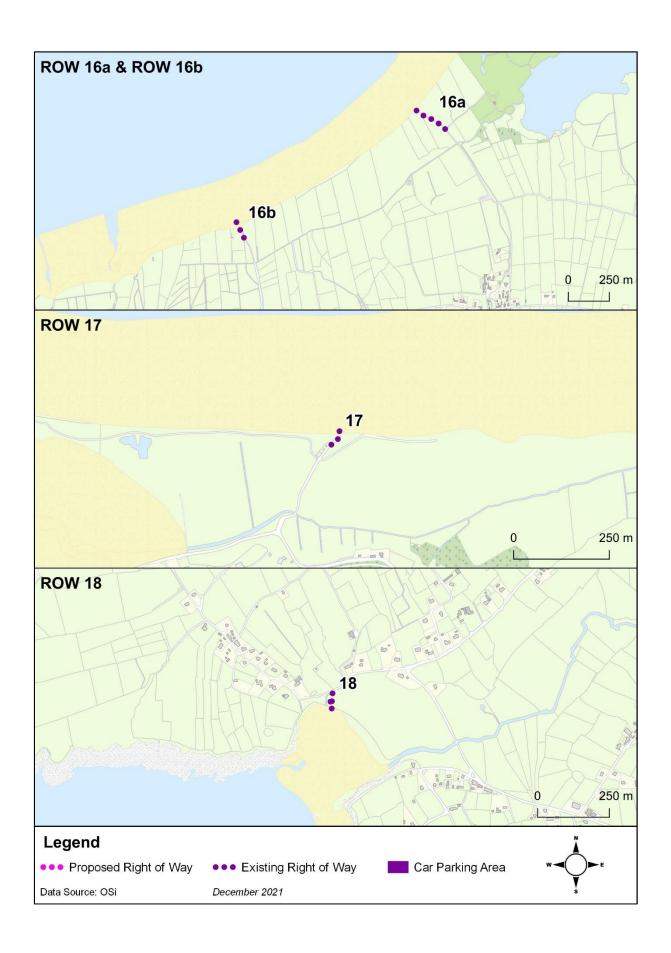




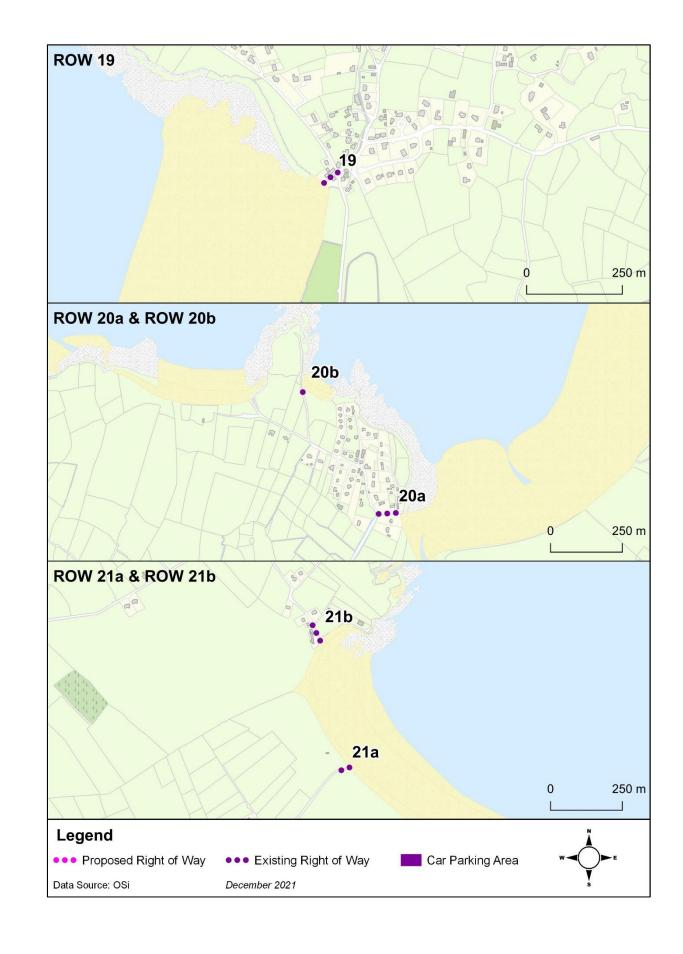






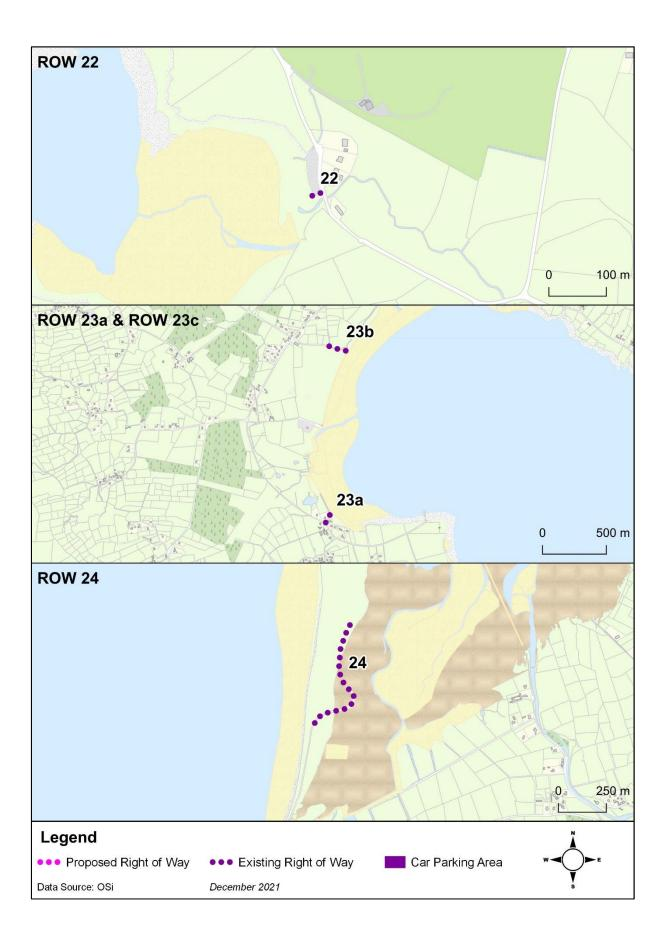


**!** 

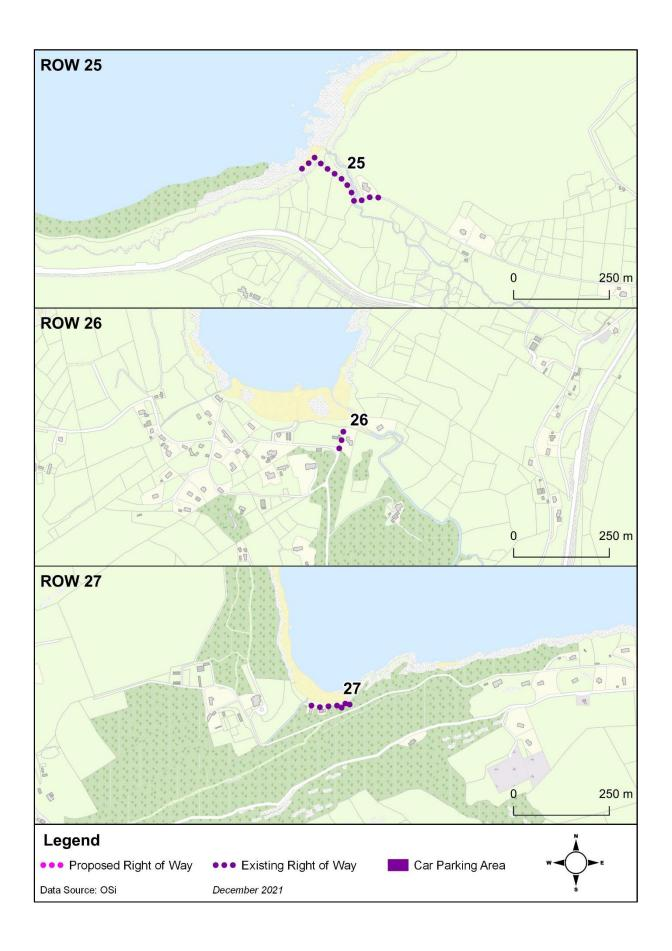


**!** 









**!** 

